

Falls Greek

Guthega to Mt Twynam

6 hrs 45 mins 14.8 km Return

Experienced only

This walk starts from Guthega and makes its way along the Snowy River to the Illawong Lodge, via the Blue Cow Creek flying fox. From the lodge, the walk crosses the suspension bridge and begins the climb up the ridge past Pounds Creek Flats to the top of Mt Twynam. From here, there is an optional side trip along the ridge line to a point with better views of the lake, before returning to Guthega.

2183m

Kosciuszko National Park

Maps, text & images are copyright wildwalks.com | Thanks to OSM, NASA and others for data used to generate some map layers.

o Kosciuszko National Is Greek Park

pension

Betts Camp

0

Ó

Iren-song Git

Covered in snow part of the year

This walk leads through an extreme alpine environment and all walkers must be well prepared. During summer, be prepared for both very hot and cold weather, high winds, rain, snow, extreme UV levels and some sections of snow or ice on the ground. Before starting this walk, check advice with Snowy Region Visitor Information Centre (02) 6450 5600, the weather forecast and the snow conditions then change your plans as needed. These notes, grades and walking times have been written for use in the summer months only. Between May and the end of October, this walk is likely to be covered in snow/ice, visitors should be carrying and be prepared to use snowshoes or cross country skis. When there is a chance of significant snow on the ground, visitors will need particularly strong navigation and snowcraft skills - tracks and signage may not be visible. For most visitors, it is best to consider this walk closed during the colder months.

Guthega

Guthega is a relatively small township, north of Perisher, and comprises mostly of hotel and lodge-style buildings. The most popular service in town is the Guthega Alpine Inn, open year round. The town is remote and access is by an all-weather dirt road. There are great views over the main range and the Guthega Pondage (part of the Snowy River Scheme). Guthega offers a great place to ski in winter, and to holiday in summer. In summer, there is plenty of walking, mountain biking, fishing and relaxing to be done. Walkers please note - there is no public water supply in the township, please fill water bottle before coming (or be willing treat and use the creek water).

Guthega Alpine Inn

Guthega Alpine Inn is on Guthega Road, about 500 metres past the base of the chairlift and 'Guthega Centre'. The hotel provides a yearround service including accommodation and meals. The hosts are friendly and the hotel provides a great base for walkers and other holiday makers. Please phone and book ahead for meals and accommodation. Phone 02 6457 5383 More info.

Flying Fox

This metal flying fox was put in place to provide a safer option for crossing Blue Cow Creek when the water rises over the rocks. There are many flying foxes in the area to help people cross creeks, especially useful during snow melt when water is cold, deep and fastmoving. In 2010, a metal bridge was installed over this creek, parallel to the flying fox, and the bridge is now the safest way to cross.

Before You walk

Bushwalking is fun and a wonderful way to enjoy our natural places. Sometimes things go bad, with a bit of planning you can increase your chance of having an ejoyable and safer walk. Before setting off on your walk check

- 1) Weather Forecast (BOM Snowy Mountains District)
- 2) Fire Dangers (Monaro Alpine, Southern Slopes)
- 3) Park Alerts (Kosciuszko National Park)

4) Research the walk to check your party has the skills, fitness and equipment required

5) Agree to stay as a group and not leave anyone to walk solo

Think before you TREK

The 'Think before you TREK' program developed by NSW Police & NPWS promotes the benefits of planning ahead for your bushwalking trip by using an easy to remember acronym:

T Take adequate supplies of food, water, navigation and first aid equipment.

R Register your planned route and tell friends and family when you expect to return.

Emergency beacon (PLB's) should be carried on walks with E

significant gaps in mobile coverage (check terrain profile).

K Keep to your planned route and follow the map and walking trails.

Topo Maps


The maps provided on wildwalks are helpful, but there are times where you may need maps covering a broader area. Maps that cover this walk include;

1:25 000 Map Series: 85252S PERISHER VALLEY, 85241N CHIMNEYS RIDGE

1:100 000 Map Series:8525 KOSCIUSZKO, 8524 JACOBS RIVER

Grade

This walk has been graded using the AS 2156.1-2001. The overall grade of the walk is dertermined by the highest classification along the whole track.



* This walk passes through very remote areas and sections have no visible track. At least one person in your group should have training and experience in off track walking and navigation. Even with these notes and a GPS these extra skills and equipment are required.



Are you ready to have fun?

Please ensure you and your group are well prepared and equipped for all possible hazards and delays. Check park closures, weather information and Fire Danger Rating before setting out. Optional side trips and alternate routes noted are not included in this walks overall grade, length or time estimate. Please allow extra time for resting and exploring areas of interest. The authors, staff and owners of wildwalks take care in preparing this information but will not accept responsibility for any inconvenience, loss or injury you may experience. Please take care, have fun - Happy Walking. Experainced walkers only: This walk passes through very remote areas and sections have no visible track. At least one person in your group should have training and experience in off track walking and navigation. Even with these notes and a GPS these extra skills and equipment are required.

Getting there Traveling by car is the only practical way to get to Car park below Guthega Alpine Inn (gps: -36.382, 148.3726). Car: A park entry fee is required for driving into the park.

This is a return, so you will finish back at the start.

Find up to date and more information inlcuding; travel directions, weather, park closures and walker feedback at http://wild.tl/gtmt

0 | Covered in snow part of the year

This walk leads through an extreme alpine environment and all walkers must be well prepared. During summer, be prepared for both very hot and cold weather, high winds, rain, snow, extreme UV levels and some sections of snow or ice on the ground. Before starting this walk, check advice with <u>Snowy Region Visitor Information Centre</u> (02) 6450 5600, the <u>weather</u> forecast and the <u>snow conditions</u> then change your plans as needed. These notes, grades and walking times have been written for use in the summer months only. Between May and the end of October, this walk is likely to be covered in snow/ice, visitors should be carrying and be prepared to use snowshoes or cross country skis. When there is a chance of significant snow on the ground, visitors will need particularly strong navigation and snowcraft skills - tracks and signage may not be visible. For most visitors, it is best to consider this walk closed during the colder months.

0 | Guthega

Guthega is a relatively small township, north of Perisher, and comprises mostly of hotel and lodge-style buildings. The most popular service in town is the Guthega Alpine Inn, open year round. The town is remote and access is by an all-weather dirt road. There are great views over the main range and the Guthega Pondage (part of the Snowy River Scheme). Guthega offers a great place to ski in winter, and to holiday in summer. In summer, there is plenty of walking, mountain biking, fishing and relaxing to be done. Walkers please note - there is no public water supply in the township, please fill water bottle before coming (or be willing treat and use the creek water).

0 | Guthega Alpine Inn

Guthega Alpine Inn is on Guthega Road, about 500 metres past the base of the chairlift and 'Guthega Centre'. The hotel provides a year-round service including accommodation and meals. The hosts are friendly and the hotel provides a great base for walkers and other holiday makers. Please phone and book ahead for meals and accommodation. Phone 02 6457 5383 More info.

0 | Car park below Guthega Alpine Inn

(480 m 10 mins) From the car park (just below Guthega Alpine Inn, on Guthega Rd, 500m past the Guthega Centre), the walk follows the concrete road down the hill, keeping the main valley to the left. The road passes a small stone building and light post, just before coming to an intersection with another road heading off to the left, below the building named 'Toibunga'. Turn sharp left: From the intersection, the walk follows the concrete road down the hill towards the dam. After about 100m, the track veers right at

another intersection, following the lower track. The concrete track turns to the right, but this walk continues straight, onto the wide dirt management trail (between the small boulders). Soon the trail bends right and comes to an intersection with a bush track.

0.48 | Int. of Guthega road servicetrail and Flying fox t

(330 m 9 mins) Turn left: From the intersection, the walk heads between the boulders and is fairly flat initially, then, near a snow gum, the track steps down steeply and then winds down the hill to a 'T' intersection above Blue Cow Creek. (There is broken glass along this section of track, left over from Snowy River Scheme Camps).

Veer left: From the intersection, the walk initially steps over a small, eroded gap in the track and then heads upstream alongside Blue Cow Creek, keeping the creek to your right. Before long, the track comes closer to the creek, and reaches a rocky crossing with a bridge and a flying fox over the creek.

0.81 | Flying Fox

This metal flying fox was put in place to provide a safer option for crossing Blue Cow Creek when the water rises over the rocks. There are many flying foxes in the area to help people cross creeks, especially useful during snow melt when water is cold, deep and fast-moving. In 2010, a metal bridge was installed over this creek, parallel to the flying fox, and the bridge is now the safest way to cross.

0.81 | Blue Cow Creek crossing

(2.2 km 50 mins) Turn right: From the intersection, the walk crosses the creek on the bridge next to the metal flying fox. The walk then follows the bush track on the other side as it climbs to the top of the ridge. From the top of the hill, the track then winds down towards the Snowy River then turns left and generally follows it upstream. Soon the walk crosses a small creek and continues up the other side, undulating through the valley, crossing several more small creeks. The track winds left, away from the Snowy River, to climb the short hill to Illawong Lodge.

3.03 | Illawong Lodge

In 1956, the year after the Guthega Dam was first filled, the Kosciuszko State Park Trust gave permission for the conversion of the then-dilapidated hut into the present simple lodge. The lodge is maintained by members of Illawong Ski Tourers and friends. The nearby suspension bridge over the Snowy River and the flying fox over Farm Creek were built by members of Illawong. NPWS now maintains the suspension bridge and a new bridge over Farm Creek which has replaced the flying fox. The lodge can be reserved by members of the general public - see <u>illawong.asn.au</u>. There is also a small emergency shelter in the base of the hut, on the western wall, with enough room for a few people to see out a blizzard, with some water, blankets and other emergency supplies. <u>More info</u>.

3.03 | Illawong Lodge

(160 m 4 mins) Turn right: From the west side of Illawong Lodge (where the emergency shelter is located), the walk heads down towards the creek following the bush track. The track winds through scrub, passing through a grass clearing along the way. The walk soon comes to a cable suspension bridge.

3.19 | Suspension Bridge

Constructed and maintained by Illawong Ski Tourers, and only a stone's throw from Illawong Lodge, this cable suspension bridge provides a safer way to cross the upper Snowy River. This provides the main access between Guthega and the Main Range. The bridge also provides great views of the valley.

3.19 | Suspension bridge

(2.6 km 1 hr 13 mins) Continue straight: From the suspension bridge, this walk crosses the Snowy River to the west bank and climbs the hill, tending to the left of the top of the hill, and continuing up through the thick scrub. This section of the walk their is not track please fan out and minimse your impact. The walk winds up the ridge line through some more shallow scrub, passing through a thin tree line. The walk continues around to the left side of the ridge, where it gets much steeper, staying high out of the gully (which is to your left). The walk continues to the top of the ridge where it is much rockier, next to the large flats near the headwaters for Pounds Creek.

5.78 | Pounds Creek Flats

Located in the far upper reaches of Pounds Creek, this large flat area on the side of the ridge makes a great place to camp. The plateau forms a shallow hanging swamp in the few months after winter, when the snow melts and pools in the area. This campsite is flat and sheltered from the wind by the mountain. Water supply from the creek is unreliable.

5.78 | Pounds Creek flats

(1.1 km 29 mins) Veer left: From the flats, this walk heads south-west, following the ridge line that runs up the steep hill. The walk winds up and around the left side of the flats towards Little Twynam, bending around to the right as it approaches the top, then climbing up into the saddle between Little Twynam and Mt Twynam.

6.85 | Twynam saddle

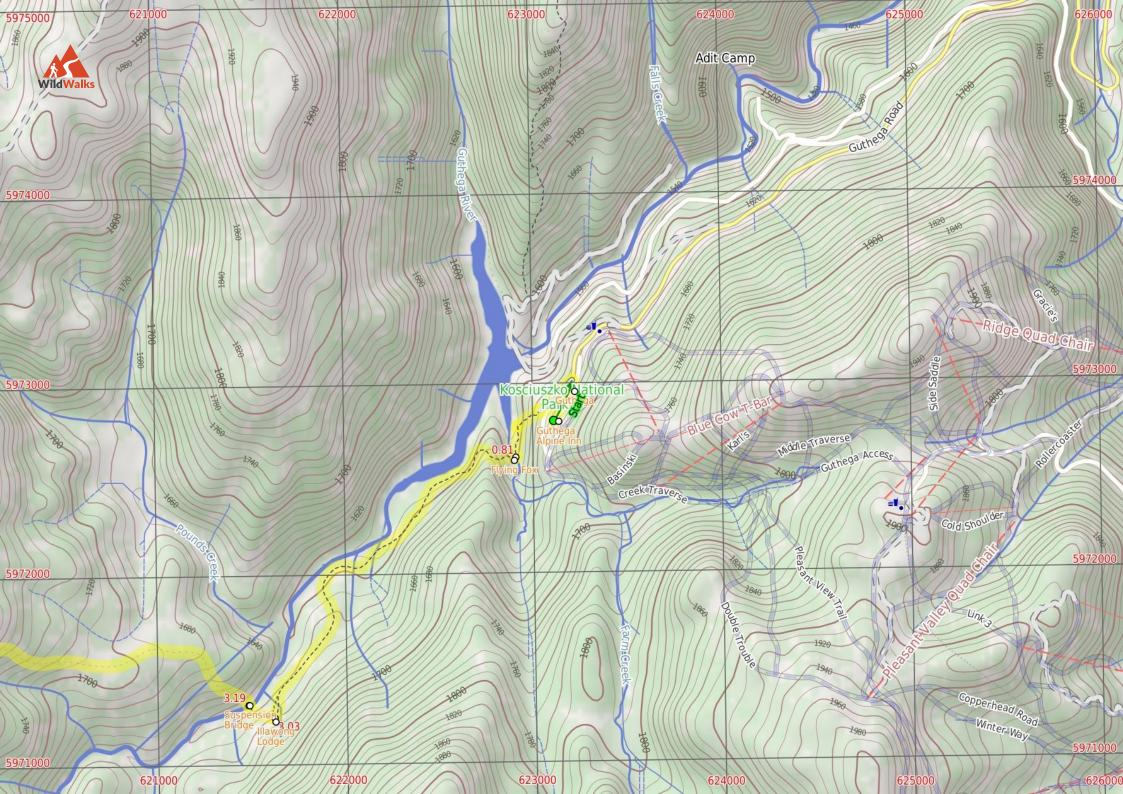
(580 m 13 mins) Turn right: From the saddle, this walk heads north up the grassy hill towards Mt Twynam, climbing up the steep hill and winding through rocky outcrops. The walk turns to the north-west and continuing up to the trig station at the top of Mt Twynam.

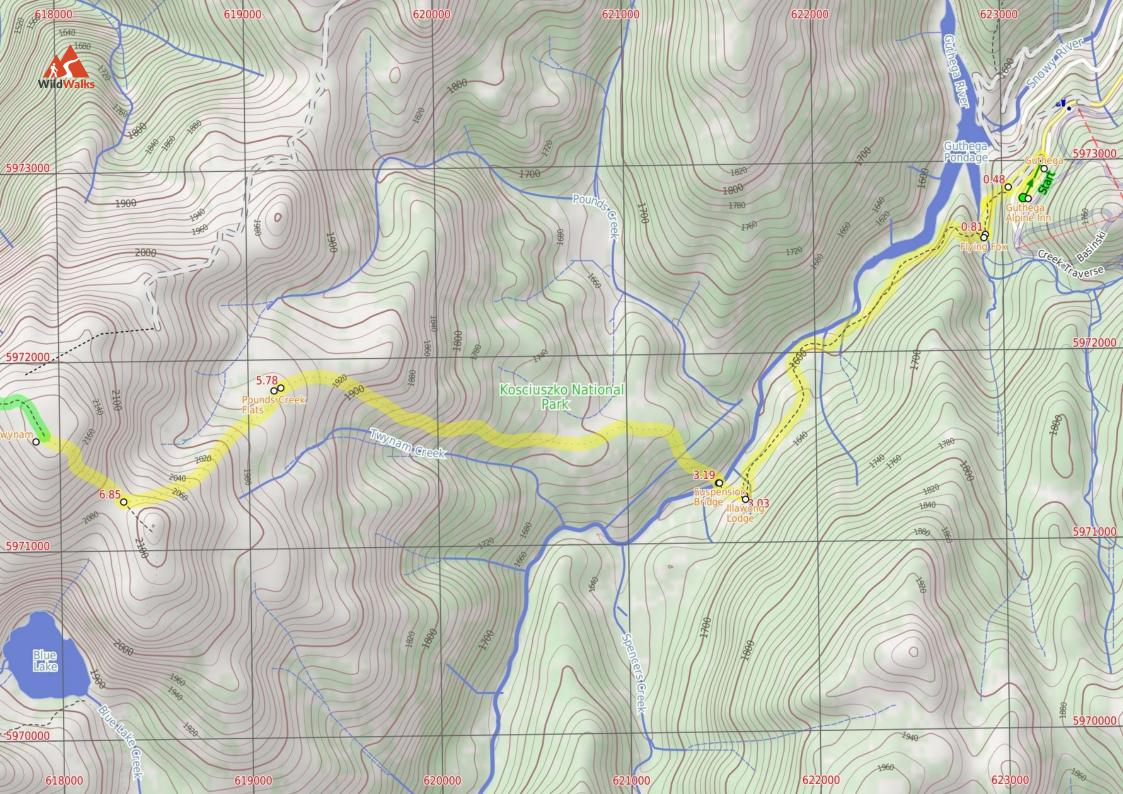
7.42 | Mt Twynam

Mt Twynam is the largest peak on the ridgeline that winds around behind Blue Lake. It was once the location of a trig station, which was used for navigation until it was taken down. The metal frame, which was the lower half of the station, still sits on the peak today.

7.42 | Optional sidetrip to Blue Lake view

(2 km 43 mins) Continue straight: From the top of the mountain, this walk heads north-west, away from Little Twynam. The walk winds down through the rocky outcrops onto the ridge line, where it meets the old management trail and follows it west along the ridge line. The trail heads anticlockwise around Blue Lake until coming around to the south. The walk continues down and along the trail until coming to the right-hand side of the last knoll. Turn left: From the intersection, the walk heads south east, towards the lake and soon reaches the top of the gentle hill. The view from here spans across the lake and down through to the gully to the northern end of Headley Tarn. At the end of this side trip, retrace your steps back to the main walk then Turn sharp left.





Summary navigation sheet for the Guthega to Mt Twynam				
From		Up/Dwn	Length	Initial directions (Use full tracknotes and maps for more detail) WildWalks
	k below Guthega Alpine Inn ,148.3726 (GR Perisher Valley, 231728)	6 -34	480 m 10 mins	From the car park (just below Guthega Alpine Inn, on Guthega Rd, 500m past the Guthega Centre), the walk follows the concrete road down the hill, keeping the main valley to the left.
track	Suthega road servicetrail and Flying fox 5,148.3717 (GR Perisher Valley, 230729)	15 -44	330 m 9 mins	Turn left: From the intersection, the walk heads between the boulders and is fairly flat initially, then, near a snow gum, the track steps down steeply and then winds down the hill to a 'T' intersection above Blue C
	w Creek crossing 8,148.3704 (GR Perisher Valley, 229726)	129 -87	2.2 km 50 mins	Turn right: From the intersection, the walk crosses the creek on the bridge next to the metal flying fox.
	g Lodge 2,148.3562 (GR Perisher Valley, 216712)	0 -28	160 m 4 mins	Turn right: From the west side of Illawong Lodge (where the emergency shelter is located), the walk heads down towards the creek following the bush track.
-	ion bridge 6,148.3546 (GR Perisher Valley, 215713)	342 0 1	2.6 km hr 13 mins	Continue straight: From the suspension bridge, this walk crosses the Snowy River to the west bank and climbs the hill, tending to the left of the top of the hill, and continuing up through the thick scrub.
	Creek flats 1,148.3288 (GR Perisher Valley, 192719)	131 0	1.1 km 29 mins	Veer left: From the flats, this walk heads south-west, following the ridge line that runs up the steep hill.
	n saddle 5,148.3196 (GR Perisher Valley, 183713)	97 0	580 m 13 mins	Turn right: From the saddle, this walk heads north up the grassy hill towards Mt Twynam, climbing up the steep hill and winding through rocky outcrops.
Mt Twy	nam	25	2 km	Optional sidetrip to Blue Lake view. Continue straight: From the top of the mountain, this walk heads north-

west, away from Little Twynam.

43 mins

 7.42
 Mt Twynam
 25

 -36.3934,148.3149 (GR Perisher Valley, 179716)
 -108

km

0.00

0.48

0.81

3.03

3.19

5.78

6.85